

Contents lists available at ScienceDirect

Earth and Planetary Science Letters

journal homepage: www.elsevier.com/locate/epsl



Glacial hydrologic conditions in the Black Sea reconstructed using geochemical pore water profiles

G. Soulet a,*, G. Delaygue a,1, C. Vallet-Coulomb a, M.E. Böttcher b,2, C. Sonzogni a, G. Lericolais c, E. Bard a

- ^a CEREGE, UMR6635, CNRS Université Paul Cézanne Aix-Marseille III, Collège de France, Europôle de l'Arbois, BP 80, 13545 Aix-en-Provence Cedex 04, France
- ^b Max Planck Institute of Marine Microbiology, D-28359, Bremen, Germany
- ^c IFREMER, Centre de Brest, Géosciences Marines BP70, F-29280 PLOUZANE cedex, France

ARTICLE INFO

Article history:
Received 15 October 2009
Received in revised form 16 April 2010
Accepted 21 April 2010
Available online 31 May 2010

Editor: P. DeMenocal

Keywords: Black Sea interstitial water salinity water isotopes advection/diffusion modelling deglaciation

ABSTRACT

Chloride and δ^{18} O compositions of interstitial water extracted from a long sediment core retrieved from the NW coast of the Black Sea allowed us to constrain the main hydrologic changes of the Back Sea during the Late Pleistocene and Holocene. Prior to its reconnection with the Mediterranean Sea (through the Marmara Sea) at approximately 9000 calendar yr before present (9 ka cal BP), the Black Sea has evolved as a fresh to brackish water lake. At the time of reconnection, hydrologic changes were drastic. Bottom water salinities changed from a few psu (practical salinity unit) to ~22 psu. Since solutes in the interstitial water column within sediments are advected and diffused the measured concentrations do not reflect those of past bottom waters. In order to reconstruct these former concentrations, we used an advection/diffusion model, Different scenarios of bottom water chloride and δ^{18} O variations were accounted for in this model in order to simulate "present day" vertical profiles for concentrations of interstitial water in order to compare them to measured ones. The comparison suggests that the glacial Black Sea was a homogeneous freshwater lake (with a δ^{18} O of $\sim -10\%$ and a salinity of ~ 1 psu). Modern hydrologic conditions would only have been reached at ~2 ka cal BP, concomitant with the onset of coccolith-rich thin layers that characterize modern basin sediments. Such delayed salinization (over ~7000 yr) in the basin may have been due to higher precipitation during the early Holocene. We also simulated the impact of a catastrophic reconnection and a smoother reconnection. Both salinity scenarios lead to undistinguishable modelled "present day" profiles, indicating that the precise impact of the last reconnection was lost due to the advection/diffusion processes.

© 2010 Elsevier B.V. All rights reserved.

1. Introduction

Today, the Black Sea is a marine water body but it has been oscillating between lacustrine and marine stages following, respectively, glacial and interglacial global sea level changes. The penultimate Black Sea marine stage occurred during the previous interglacial (Schrader, 1979; Stoffers et al., 1978). The Black Sea became a lake more or less at the onset of the Last Glacial when global sea level dropped below its outlet (Arz et al., 2008; Zubakov, 1988). Reconnection between the Mediterranean Sea and the Black Sea, through the Marmara Sea, occurred at the end of the last deglaciation during global sea level rise. Previous studies agree with the timing of the last connection between the Black Sea and the Mediterranean Sea, recently dated to 8.4 ¹⁴C ka BP (Major et al., 2006; Marret et al., 2009).

0012-821X/\$ – see front matter © 2010 Elsevier B.V. All rights reserved. doi:10.1016/j.epsl.2010.04.045

However, the mechanism of refilling in the Black Sea is still a matter of debate since researchers have both proposed the Black Sea abrupt "Flood Hypothesis" (Ryan et al., 1997, 2003) or the continuous "Outflow Hypothesis" (Aksu et al., 2002a; Hiscott et al., 2007).

In oceans or lakes, bottom water is continuously trapped within the pores of sediment and buried together with the sediment. Since bottom water geochemistry is directly linked to basin hydrology and regional climate changes, interstitial water composition is useful for reconstructing hydrologic and climatic changes. Sixty years ago, Bruyevich (1952) published measurements of interstitial fluid composition providing the first direct evidence of marked fluctuations in Black Sea salinity during the Quaternary. However, the measured chloride concentration of the pore water does not correspond to the past bottom water chloride content due to molecular diffusion and advection within sediments (e.g. Jørgensen et al., 2001, 2004; Manheim and Chan, 1974; Manheim and Schug, 1978). Not only do these processes influence the age relationship between the sediment and the pore water, but also alter the original water composition. Manheim and Chan (1974) attempted to correct the chloride concentration for these modifications and provided the first quantitative paleo-salinity estimation of 6 psu (practical salinity unit) for Black Sea bottom water, immediately before its reconnection to the

 $^{^{}st}$ Corresponding author. Tel.: +33~04~42~50~74~25.

E-mail address: soulet@cerege.fr (G. Soulet).

Present address: LGGE, 38402 Saint-Martin-d'Hères Cedex (France).

² Present address: Leibniz Institute for Baltic Sea Research, Geochemistry and isotope Geochemistry Unit, Marine Geology Section, Seestr.15 D-18119 Warnemünde, Germany.

Marmara Sea. The correction was based on the steady state solution of the diffusion equation, and, unfortunately, ruled out transient changes from the procedure. Recently, this type of approach was applied more precisely using numeric models and high-resolution geochemical profiles in order to reconstruct the salinity, the δ^{18} O, and the δ D of oceanic deep water in several places during the Last Glacial Maximum (LGM) (e.g. Adkins and Schrag, 2003; Paul et al., 2001; Schrag and DePaolo, 1993; Schrag et al., 1996). Following these latter works, we applied this method to high resolution geochemical profiles from Black Sea sediments.

Besides the strong controversy surrounding the conditions of the last reconnection in the Black Sea, the salinity just prior to the last reconnection is also a matter of debate. On one hand, a fresh Black Sea "Lake" (e.g. Ballard et al., 2000; Major et al., 2002; Ryan et al., 1997) would have allowed coastal farming on exposed shelves. As a consequence, a catastrophic flood would have accelerated dispersion of Neolithic farmers into the interior of Europe, providing a historical basis for widespread Deluge myths (Ryan and Pitman, 1998). On the other hand, a brackish or salty Black Sea (e.g. Mudie et al., 2002a; Yanko-Hombach, 2007) would have prevented any massive settlement along the Black Sea coast. Therefore, determining the salinity of the isolated Black Sea is of interest in the context of ongoing discussions regarding the impacts of the last reconnection. An accurate salinity estimation is also needed in order to better understand paleoenvironmental proxies of the isolated Black Sea since currently there is no analogue to this ancient giant lake.

In order to provide new insights into these topics, we estimated the composition of Black Sea water (salinity, $\delta^{18} O_{water}$) during its last fresh to brackish phase. We also tried to constrain salinity and $\delta^{18} O_{water}$ changes in the NW Black Sea shelf since the LGM, as well as characterize the rate of basin salinization.

2. Methods

2.1. Hydrography and site location

The semi-enclosed Black Sea basin is connected to the Mediterranean Sea via the Marmara Sea and two shallow straits. The Bosphorus Strait (~35 m deep) links the Black Sea to the Marmara Sea. The Dardanelles Strait (~80 m deep) links the Marmara Sea to the Mediterranean Sea. Currently, the hydrology of the system is characterized by an estuarine-type circulation (Fig. 1). Therefore,

the Black Sea is characterized by a stable pycnocline between 100 to 200 meters in water depth that separates brackish surface water (\sim 18 psu) from more saline deep water (\sim 22 psu) of Mediterranean origin (Özsoy et al., 2002). Stratification strongly reduces the ventilation of deep water leading to anoxic conditions below \sim 150 m water depth. The isotopic composition of Black Sea water reflects this water stratification: values of δ^{18} O vary from approximately -2.8% in the less saline upper 50 m to approximately -1.8% in more saline water below 200 m (Rank et al., 1999).

MD04-2770 and MD04-2790 sister cores (see Appendix A for a brief core description) were recovered at exactly the same location in the NW Black Sea shelf (44°13' N, 29°59' E) in the Danube deep sea fan (Fig. 2), during the 2004 Assemblage-1 cruise within the European ASSEMBLAGE project (EVK3-CT-2002-00090). The coring site was chosen on the basis of a seismic profile determined during the Ifremer BlaSON2 survey in 2002 and shot on the slope away from the Danube Canyon system. The seismic profile (Fig. 3) shows a thick sediment sequence that presents a regular succession of layers neither deformed nor structured by tectonic movements. Additionally, the seismic profile does not provide any evidence of a turbiditic sequence or a fluid seepage in the investigated area. Therefore, the coring site is expected to preserve undisturbed pore water and to only record climatic and/or hydrologic changes. Currently, the coring site lies within Black Sea bottom water at a water depth of 350 m, and is characterized by a salinity of ~22 psu (Özsoy et al., 2002) and by δ^{18} O values of approximately -1.8% (Rank et al., 1999).

2.2. Interstitial water geochemistry

MD04-2770 sediment samples were taken onboard for pore water extraction at section ends immediately after cutting core sections. A sub-sampling was performed along the sections in order to improve data resolution. Samples were squeezed at 4 °C with a sediment squeezer. Interstitial water samples were stored in vials wrapped with Parafilm® and were kept refrigerated. Chloride concentrations were determined as described by Jørgensen et al. (2001) after a 100-fold dilution of pore water by non-suppressed ion chromatography (Waters, column IC-Pack $^{\text{TM}}$, 50×4.6 mm). The injection volume was 100 µl, the flow rate was 1.0 mL/min, and the eluent was 1 mM isophtalate buffer in 10% methanol adjusted to pH 4.7 with a saturated Na-borohydrate solution. The typical relative uncertainty was \pm 5%. δ^{18} 0 values of the water were determined by mass spectrometry at

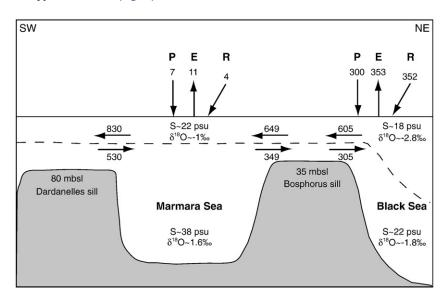


Fig. 1. The modern water exchange pattern in the Aegean–Marmara–Black Seas system. Numbers associated with the arrows are the mean annual water fluxes in Km³/yr, in the Turkish Straits System after Özsoy and Ünlüata (1997), as well as for precipitation (P), evaporation (E), and continental runoff (R). Salinity S and S¹⁸O are, respectively, given in psu and in S0 vs. SMOW (Özsoy and Ünlüata, 1997; Rank et al., 1999).

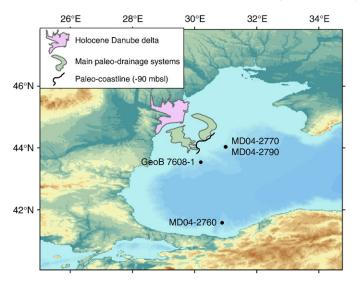


Fig. 2. Location of the coring site. Also shown are the coring sites of cores GeoB 7608-1 (Bahr et al., 2006) and MD04-2760 (Kwiecien et al., 2008). The map shows the Holocene Danube Delta, the main drainage systems of the Glacial Danube, and the associated Last Glacial coastline from Popescu et al. (2004).

Cerege (Aix-en-Provence, France). Water samples were equilibrated with CO_2 gas in an automated HDO Thermo-Finnigan equilibrating unit and measured on a dual inlet Delta Plus mass spectrometer. Results are reported as delta values, representing deviations in per mil (‰) from VSMOW. We performed replicate analyses on all of the measured samples. The total uncertainty for the $\delta^{18}O$ value was less than 0.05% (1σ).

2.3. Interstitial water modelling

2.3.1. Diffusion/advection model

Interstitial fluid profiles were modelled using the one-dimensional tracer diffusion/advection equation (Berner, 1980):

$$\varphi(z) \cdot \frac{\partial C(z,t)}{\partial t} \, = \, \frac{\partial}{\partial z} \left(\varphi(z) \cdot \frac{D(z,t)}{\theta(z)^2} \cdot \frac{\partial C(z,t)}{\partial z} \right) - \varphi(z) \cdot u(z,t) \cdot \frac{\partial C(z,t)}{\partial z} \quad (1)$$

where z is the depth below the water-sediment interface (i.e. below sea floor) and t is the time. C is the concentration of the interstitial water tracer of interest, Φ is the porosity, θ is the tortuosity, and D is the molecular diffusivity of the geochemical tracer. Empirical functions of D were taken from Boudreau (1997) and references therein. Porosity was calculated as a function of depth (z) based on a smooth fit of the measured data (Appendix B). The use of tortuosity (θ) followed the model of Boudreau and Meysman (2006). The advection of interstitial water was accounted for using the vertical velocity (u), which corresponds to the water flux due to compaction which occurs during sediment burial. In addition, a possible upward or downward water flux (v) due to geologic settings was introduced. Assuming the steady state compaction, the fluid velocity is (Luff and Wallmann, 2003):

$$u(z,t) = \frac{\Phi_{\infty} \cdot \frac{1 - \Phi_{0}}{1 - \Phi_{\infty}} \cdot SR(t) - \nu_{0}\Phi_{0}}{\Phi(z)}$$
 (2)

where SR is the sedimentation rate, v_0 is the value of v at the top of the sediment column, and Φ_0 is the porosity at the water-sediment interface. Steady state compaction is based on the assumption that there is a depth below which porosity does not change (Φ_∞) (Appendix B). Sedimentation rate evolution was derived from the sister core MD04-2790 age model (Appendix A).

We developed a finite difference code in order to integrate the diffusion/advection differential Eq. (1) in time. The sediment column height was set to 100 m. The duration of the diffusion/advection simulation was set to 20 Kyr. The initial vertical geochemical profile was assumed to be homogeneous at the $C_{\rm LGM}$ value all along the length domain. $C_{\rm LGM}$ is the tracer concentration ([Cl $^{-}$] $_{\rm LGM}$; $\delta^{18}O_{\rm LGM}$) of the Black Sea bottom water at the LGM (i.e. approximately 20 Kyr ago). The model top boundary condition was forced with the time evolution of the water-sediment interface concentration using the tracer of interest ([Cl $^{-}$](t) or $\delta^{18}O(t)$). At each time step, the model accounted for the new boundary condition at the top, and vertically advected and diffused the tracers ([Cl $^{-}$] and $\delta^{18}O$), according to Eq. (1). At the end of the 20 Kyr simulation, the modelled "present day" vertical profile could then be compared with the one measured from interstitial water by calculating a Root Mean Square (RMS) distance.

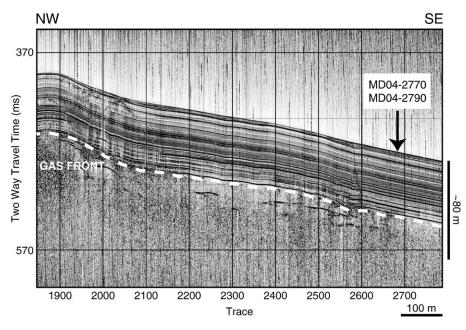


Fig. 3. The seismic profile (B2CH96, acquired in 2002 during the BlaSON2 cruise) of the coring site. The bold dashed white line represents the gas front.

2.3.2. Model forcing

We tested different probable scenarios of [Cl⁻] and δ^{18} O changes in the bottom water (including LGM tracer concentrations [Cl⁻]_{LGM} and δ^{18} O_{LGM}), as well as different advection values (ν_0).

Using different data enabled us to roughly constrain past variations of [Cl $^-$] and $\delta^{18}{\rm O}$ in bottom water. As described below, we combine these data to determine different probable scenarios as inputs to our advection/diffusion model. In all simulations, Black Sea glacial values [Cl $^-$] $_{\rm LGM}$ and $\delta^{18}{\rm O}_{\rm LGM}$ were tested. We also tested two different sets of scenarios for [Cl $^-$] variations in order to characterize the refilling conditions of the Black Sea "Lake" at the reconnection with the Marmara Sea: the "Outflow" vs. the "Flood" hypotheses (Fig. 4A, B). In scenarios of [Cl $^-$] variations, the age at which Black Sea bottom water reached modern salinity was also tested (Fig. 4A, B), whereas the age of the last reconnection was considered as a known

parameter and set to 9 ± 0.5 ka cal BP. This age and its uncertainty corresponded to the radiocarbon age of the last reconnection (8.4 14 C ka BP; Major et al., 2006; Marret et al., 2009), calibrated (Reimer et al., 2009) after correction by a reservoir age ranging from 0 to 900 yr depending upon water depth (Kwiecien et al., 2008).

In the following (text and figures), the chloride content was converted into salinity by applying a factor of 1.807 ($S=1.807 \times [\text{Cl}^-]$; Cox et al., 1967) for easier comprehension. Scenarios of salinity changes in the bottom water were built differently for both reconnection conditions. Those reflecting the "Outflow" hypothesis (Aksu et al., 2002a; Hiscott et al., 2007) were built by linearly increasing the salinity from its unknown glacial value (S_{LGM}) to a modern value of 22 psu between the reconnection time and the time at which the salinity was expected to have remained stable at 22 psu. Salinity scenarios reflecting the "Flood" hypothesis (Ryan et al., 1997,

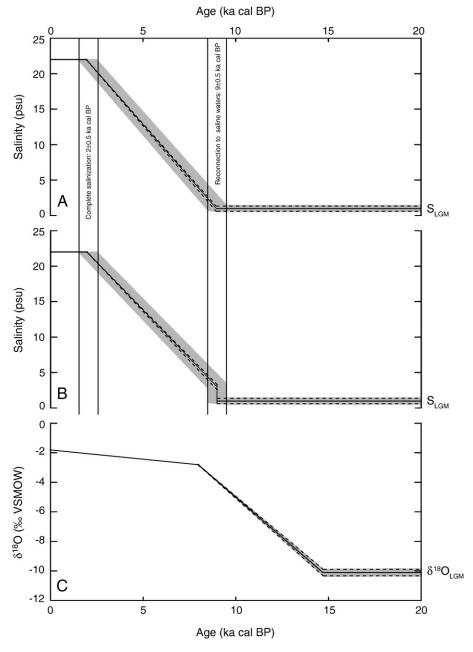


Fig. 4. A and B: two ensembles of bottom water salinity change scenarios over the past 20 Kyr leading to modelled "present day" profiles that best fit the measured profile. Two different refilling conditions for the Black Sea "Lake" reconnection with the Marmara Sea were tested (A: "Outflow" vs. B: "Flood" hypotheses). C: scenarios of δ^{18} O evolution leading to modelled "present day" profiles which best fit the measured profile. Among the numerous tested scenarios, only scenarios which fulfilled the solution criteria of the modelling procedure (a minimal RMS and a similar value ν_0 for [CI $^-$] and δ^{18} O modelling, see Section 2.3.3) are presented (the shaded area on each graph). The scenarios shown as full and dashed black lines in A, B, and C lead to the corresponding simulated profiles in Fig. 6A, B, C.

2003) were built as the previous ones, with a sudden salinity increase at the time of the reconnection. The amplitude of this increase (Table 1) due to the "flood" was calculated by estimating the volume (Myers et al., 2003) of saline water (38 psu) required to fill the isolated Black Sea lowered to -90 meters below the sea level (mbsl) (Popescu et al., 2004).

Carbonate δ^{18} O data from fresh to brackish ostracod shells (a type of benthic fauna) from cores recovered in the vicinity of our study area (Bahr et al., 2006, 2008) constrained the amplitude and the direction of bottom water δ^{18} O changes during the isolated phase before the reconnection. Therefore, we built the δ^{18} O evolutions of the bottom water (Fig. 4C) by roughly mimicking the carbonate data. Bottom water δ^{18} O remained constant at the unknown glacial value (δ^{18} O_{LGM}) until 14.8 ka cal BP then linearly increased up to -2.8% vs. VSMOW at 8 ka cal BP. The latter value corresponds to an ostracod δ^{18} O value of 0.68% vs. PDB (Bahr et al., 2006), obtained using a transfer function provided by Rösler and Lange (1976) applying the present day bottom water temperature of 9 °C. The value is very close to the present day bottom water δ^{18} O (-2.2% vs. VSMOW). The steady increase in the bottom water δ^{18} O is partly linked to global climate warming during deglaciation, which has increased the δ^{18} O of precipitation feeding (directly or indirectly) the Black Sea lake (Bahr et al., 2006).

Starting at the reconnection to the global ocean, an increase in Black Sea salinity led to the disappearance of fresh to brackish ostracods. Therefore, ostracod $\delta^{18}{\rm O}$ data do not exist for the past 8 kyr. Since bottom water $\delta^{18}{\rm O}$ at 8 ka cal BP was very close to the present day value and without any other constraint, we constructed the last part of the bottom water $\delta^{18}{\rm O}$ scenarios by assuming that $\delta^{18}{\rm O}_{\rm water}$ increased linearly from -2.8% vs. VSMOW to the present value of -2.2% vs. VSMOW.

2.3.3. Model solution

Bottom water scenarios were independently tested for [Cl $^-$] and $\delta^{18}{\rm O}$ for different initial (glacial) values [Cl $^-$]_{LGM}/ $\delta^{18}{\rm O}$ _{LGM} and different vertical fluid advection ν_0 . For each scenario, the model simulated a "present day" vertical profile of [Cl $^-$] and $\delta^{18}{\rm O}$ in the sediment which can be compared to measurements by calculating an RMS distance. We retained the ones leading to the smallest RMS distance between modelled and measured tracer profiles as probable scenarios.

Furthermore, vertical fluid advection v_0 is common to both tracers since it originates from the specific geologic settings of the coring site: this additional constraint allowed us to reduce the number of possible scenarios. This cross validation improved the robustness of our results.

3. Results

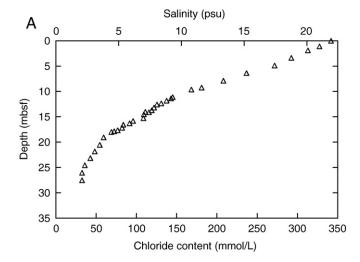
3.1. Measured geochemical profiles

The dissolved chloride concentration increases upward from approximately $1.1~\rm g/L$ (equivalent to a salinity of 2 psu) at the core base to $12.1~\rm g/L$ (equivalent to a salinity of $21.9~\rm psu$) at the core top (Fig. 5A). The latter value is consistent with current salinity in the Black Sea at a depth of approximately $300-400~\rm m$ (i.e. below the

Table 1Estimations of Black Sea global average salinity after an instantaneous refilling of the Black Sea "Lake" ("Flood" Hypothesis).

"Flood" age (ka cal BP)	Approximate global sea level (mbsl) ^a	Maximum inflowing water volume (Km ³)	Black Sea salinity increase (psu)
9.5	-29	25,800	1.8
9	-23	28,340	2.0
8.5	-19	30,030	2.1

^a Lambeck et al. (2007).



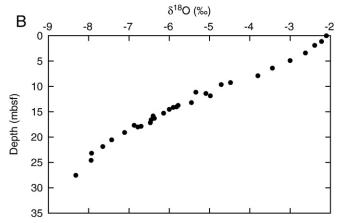


Fig. 5. Geochemical profiles measured in interstitial water from core MD04-2770. A: chloride concentration (mmol/L) also presented in salinity practical unit (psu; $S = 1.807 \times [\text{Cl}^-]$; Cox et al., 1967). B: δ¹⁸O in % vs. VSMOW. Depth is in meters below the sea floor (mbsf).

pycnocline (Fig. 1)). The δ^{18} O of interstitial water increases upward from much depleted values (-8.3% vs. VSMOW) to more enriched ones (-2.1% vs. VSMOW) (Fig. 5B). The latter value is in good agreement with current bottom water data for this water depth (Rank et al., 1999; Fig. 1).

The obtained chloride profile as well as $\delta^{18}O$ profile (available in Table 2) point to the presence of "fresh" to low saline, $H_2^{18}O$ -depleted pore water buried in Late Pleistocene sediments and are related to recent marked fluctuations in water salinity and $H_2^{18}O$ contents.

3.2. Modelled geochemical profiles

Among the numerous S and $\delta^{18}O$ scenarios tested (Fig. 4), some of them lead to "present day" modelled profiles that fit measured profiles for a common value v_0 (conditions used to validate the tested scenario). The range of the additional advection flow (v_0) was found to be 35 ± 10 cm/Kyr.

The best fit to the [Cl $^-$] data was obtained for a S_{LGM} value of 1 ± 0.35 psu, only if the Black Sea reached a modern salinity value at 2 ± 0.5 ka cal BP (Fig. 6A, B; Fig. 4A, B). The finding is valid for both the "Outflow" and the "Flood" hypotheses.

The best fit to the δ^{18} O data was obtained for a δ^{18} O_{LGM} of $-10.1\pm0.2\%$ (Figs. 6C, 4C). An independent test of this estimate was provided by the carbonate δ^{18} O data from ostracod shells (benthic fauna) in cores recovered in the vicinity of our study area (Bahr et al., 2006). A transfer function (Rösler and Lange, 1976) relates the carbonate δ^{18} O value, the water δ^{18} O value, and the water temperature. By applying

Table 2 Interstitial water $\delta^{18}{\rm O}$ and chloride content of core MD04-2770.

Core depth (cm)	δ ¹⁸ Ο (‰)	[Cl ⁻] (mmol/L)
		342
0 113	-2.10	342
	-2.22	
190	-2.39	313
340 490	-2.62	292
	-3.00	272
640	-3.44	237
790	-3.80	208
925	-4.48	181
964	-4.71	168
1114	-5.34	145
1139	-5.09	143
1185	-4.98	138
1235		131
1260		126
1320	-5.45	122
1375	-5.78	119
1404	-5.82	111
1414	-5.90	116
1453	-6.00	109
1528	-6.14	108
1583	-6.40	96
1629	-6.37	92
1659	-6.45	84
1717	-6.47	82
1767	-6.87	77
1787	-6.70	73
1801	-6.78	69
1909	-7.11	59
2054	-7.43	55
2186	-7.65	48
2317	-7.93	43
2458	-7.94	36
2606		33
2754	-8.32	33

the transfer function to ostracod $\delta^{18}O$ data spanning the interval from 20 to 16.5 ka cal BP, and by using the inferred glacial bottom water $\delta^{18}O_{LGM}$ value of $-10.1\pm0.2\%$, a bottom water temperature of ~ 4 °C was determined. This is very close to the temperature of the density maximum for freshwater, which is expected for bottom waters during a glacial period. Such consistency between the carbonate data and our reconstruction for glacial waters independently supports our results.

4. Discussion

4.1. Robustness of the modelling results

Our modelling procedure is based on several parameters: the porosity, the diffusion coefficient, the advection (v_0), and the sedimentation rate, as well as the initial geochemical profile. These parameters are discussed below.

4.1.1. Does interstitial water geochemistry only reflect Black Sea hydrologic changes?

Evaluating the closeness (RMS distance) between measured and "present day" modelled profiles for [Cl $^-$] and δ^{18} O is relevant only if the measured profiles have not been affected by diagenetic processes other than advection/diffusion. The main additional process that may modify chloride and H_2^{18} O concentrations under these settings is the dissociation of gas hydrates, either in situ or during core retrieval. Hydrate dissociation would release water and, consequently, would decrease the salinity of the interstitial water. However, the theoretical minimum water depth for hydrate formation is 725 mbsl, \sim 400 m below the core site water depth (Naudts et al., 2006 and references therein). Since our coring site is well outside of the hydrate stability field, and has always been, gas hydrate dissociation and the corresponding interstitial water freshening can be excluded. Further-

more, water released during hydrate dissociation enriches the interstitial water in $\rm H_2^{18}O$ (Jenden and Gieskes, 1983) which, if it had actually occurred, would not be consistent with the observed continuous down-core decrease in $\delta^{18}O$ (Fig. 5B). At the coring site, the chloride content and the $\delta^{18}O$ can be considered as conservative tracers that are only influenced by advection and diffusion. Therefore, we are confident that chloride content and $\delta^{18}O$ interstitial water profiles only reflect changes in bottom water chemistry, when starting from fresh-brackish conditions that prevailed during the last glacial period, indicating that our measured geochemical profiles can be used to validate our modelling results.

4.1.2. Sensitivity to model parameters

The majority of model parameters (Fig. 4) were either measured (\varPhi, SR) or taken from the literature $(D, \theta).$ Parameter uncertainties are difficult to assess and propagate in the model. Instead we evaluated the sensitivity of the modelled geochemical profiles to each parameter. [Cl $^-$] and $\delta^{18}\mathrm{O}$ profiles, simulated by varying the sedimentation rate by $\pm 25\%$ fell within the measurement uncertainties. Therefore, our results are not very sensitive to this parameter. By varying the effective diffusivity $\left(\frac{\varphi\cdot D}{\theta^2}\right)$ by $\sim 5\%$, the simulated profiles differed in salinity by less than 0.3 psu, and in $\delta^{18}\mathrm{O}$ by less than 0.1%. We also tested the impact of the unknown advection parameter $\nu_0.$ ν_0 simulates a possible fluid flow induced from below by specific geologic settings. By varying ν_0 within 10 cm/Kyr, the simulated profiles differed in salinity by less than 0.3 psu and, in $\delta^{18}\mathrm{O}$ by less than 0.1%.

It appears that a 5% uncertainty in the effective diffusivity and a $\pm\,10$ cm/Kyr uncertainty on v_0 had a similar and limited influence on simulated "present day" geochemical profiles. v_0 is a free parameter since it is completely unknown. Therefore, in addition to a potential fluid flow induced by specific geologic settings, v_0 may account for uncertainties in other parameters. Since the "best fit" value of v_0 is small (0.35 mm/yr), it is difficult to estimate which part of v actually corresponds to a fluid flow and which part may correspond to the uncertainty of other parameters. One way to address this question would be to derive the value of the effective diffusivity (more precisely its relationship with porosity) required to fit our measurements without any advection (v). However, this was beyond the scope of the current study.

4.1.3. Initial and boundary conditions of the model

In order to integrate Eq. 1 over time, we needed to prescribe the vertical profiles of tracer concentrations at the beginning of the simulation (i.e., 20 Kyr ago) and fix the tracer concentration at the bottom of the sedimentary column. Both the initial profile and the lower boundary condition had a significant influence on the results since: 1) diffusion is governed by the concentration gradient and, 2) upward advection transports solutes from lower depths. We used a 100 m-long homogeneous C_{LGM} profile as the initial condition based on the following physical considerations. First, the original geochemistry of the bottom water is well preserved in the sediments. A rough measure of the rate at which diffusional migration competes with the sedimentation rate is the ratio of the effective diffusion coefficient to the sedimentation rate ($SH = \frac{\phi \cdot D}{\theta^2 \cdot SR}$, where $\Phi = 0.6$), expressed as a scale height (Manheim and Schug, 1978). Throughout glacial history in the Black Sea, the sedimentation rate at our coring location was very high, typically 100 to 150 cm/Kyr (Soulet et al., in prep.), leading to scale heights of 16 to 11 m and 12 to 8 m, respectively for δ^{18} O and Cl⁻. During the late glacial phase of the Black Sea, minor fluctuations in δ^{18} O were recorded (Bahr et al., 2006; Kwiecien et al., 2009). Most likely, salinity fluctuations were also minor, since there is no evidence of marine water intrusion in the glacial isolated Black Sea (Table 3) during the last 50 Kyr. Hence, [Cl $^-$] and δ^{18} O gradients were likely very small within the interstitial water column. Therefore, the combination of exceptionally rapid sediment deposition at our coring location and

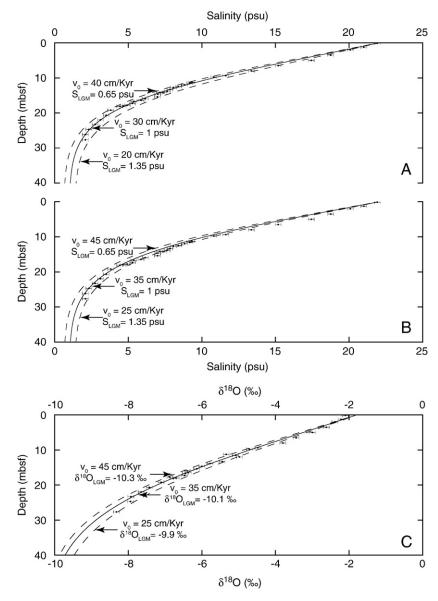


Fig. 6. "Present day" geochemical profiles in interstitial water simulated with bottom water scenarios shown with the same line pattern in Fig. 4A, B, and C (for different values of v_0). Black dots are salinity (A and B) and δ^{18} O (C) measurements in interstitial water of sediment core MD04-2770 (same as in Fig. 5), with error bars representing the analytical precision (1 σ).

minor fluctuations in bottom water salinity and δ^{18} O throughout the last glacial must have allowed preservation of the original geochemistry of glacial waters within pores of the sediment column.

Second, the minimum height of the sedimentary column to be represented by the model was few tens of meters, corresponding to the height over which tracers were affected by diffusion and advection during the simulation duration of 20 Kyr. Given this duration, and without advection, the Einstein–Smoluchowsky relationship provided an estimation of the length of diffusion of the tracers: $d=\sqrt{\frac{2\cdot\Delta t\cdot\varphi\cdot D}{\theta^2}}$ (where $\Delta t=20$ Kyr, and $\Phi=0.6$). The length is approximately 19 m

and 23 m, respectively, for Cl $^-$ and δ^{18} O. By adding the \sim 10 m of sediment deposited at our coring location over the last 20 Kyr, indicates that, without advection, only the first third of the 100 m length domain is significantly modified by diffusion. The effect of upward advection (ν) is to counteract the downward diffusion of solutes from saline waters. We determined a mean upward advection of 35 cm/Kyr, indicating that interstitial water geochemistry in our sediment column is impacted by solutes located within the 7 m of the underlying sediment over a time period of 20 Kyr.

Therefore, over the time period of 20 Kyr, only the upper first \sim 30 m of the modelled sediment column is significantly modified by

Table 3Ages of two lacustrian molluscs from cores retrieved during the 2004 Assemblage-1 cruise showing that the Black Sea was isolated at least since the last 50 ka cal BP.

Core	Water depth (m)	Sample depth (cm)	Sample code	Laboratory code	Dated material	Uncalibrated AMS 14 C age (yr BP, $\pm1\sigma$)	Calibrated age ^b (yr BP, $\pm 2\sigma$)
MD04-2753	63	1063	FG-108	POZ ^a	Dreissena	$42\ 300 \pm 1100$ $31\ 000 + 400$	46 000 ± 2100
MD04-2754	453	1580	FG-53	POZ ^a	Turricaspia		35 600 + 800

^a Poznan Radiocarbon Laboratory.

b Calibrated to calendar age Reimer et al. (2009).

advection/diffusion processes. Since this is a first order estimate, we empirically tested the required model height, that is, the sediment height over which tracer concentrations were significantly influenced during a 20 Kyr simulation. In fact, adopting a very long sedimentary column insures that the boundary condition (fixed tracers value at the modelled sedimentary column base) does not influence advection and diffusion of tracers in the upper part of the modelled profile.

4.2. Origin of interstitial water advection

The positive value for v_0 physically corresponds to an upward advection of water through the sediment column, induced from below, and is distinctly different from the water flux due to sediment compaction during burial, which arises from a porosity decrease. At the coring location, v_0 is very small (0.35 mm/yr) but plays a significant role in the diffusion/advection model since over a modelling duration of 20 Kyr, it transports solutes from below to a height over \sim 7 m.

Advection of water in marine sediments may be caused by multiple processes. For example, changes in the heat gradient (which induces thermal expansion of interstitial water) as well as the diagenetic alteration of clays at great depths (which releases water) (Boles and Franks, 1979) may induce small interstitial overpressure that may lead to a small upward motion in the interstitial fluid. However, in this study, the driving process cannot be firmly constrained with the available data. Such small advection was also reported within the sediment of the Black Ridge (U.S. Atlantic passive margin), but its origin was also unknown (Egeberg and Dickens, 1999).

4.3. The isolated Black Sea: a giant fresh water lake?

Many observations like drowned coastal and alluvial features, and erosional unconformities on continental shelves, support the existence of low-stands (e.g. Aksu et al., 2002b; Görür et al., 2001; Kaplin and Selivanov, 2004; Lericolais et al., 2007, 2009; Popescu et al., 2004; Ryan et al., 1997, 2003). Although not well dated (Popescu et al., 2004), the lowest level, approximately 100 m below present, seemed to have occurred around the Last Glacial Maximum. As a consequence, during the Last Glacial Maximum, the coring site was approximately 250 mbsl (today ~350 mbsl). Therefore our conclusions, S_{LGM} (1 \pm 0.35 psu) and $\delta^{18}O_{LGM}$ ($-10.1 \pm 0.2\%$), clearly suggest that the Black Sea "Lake" was a freshwater body at least in the upper 250 m. Recent studies (Bahr et al., 2006; Kwiecien et al., 2008, 2009) have suggested that the entire Black Sea "Lake" water column would have been uniform on the basin scale prior to ca 14.5 ka cal BP. In fact, stable oxygen isotopic records from a core transect along the NW Black Sea slope, spanning depths from 200 to 2000 mbsl (Bahr et al., 2006), show exactly the same pattern as those recorded from a core recovered in the SW Black Sea (Kwiecien et al., 2009) both in trend and in amplitude until 14.5 ka cal BP. Furthermore, the reservoir age of the Black Sea "Lake" has been homogeneous in depth until 14.5 ka cal BP (Kwiecien et al., 2008). All of these observations strongly suggest that the Black Sea "Lake" was a homogeneous freshwater body since the LGM, until at least 14.5 ka cal BP.

However, a few studies contradict our results and interpretations. Using an approach similar to ours, Manheim and Chan (1974) found that bottom Black Sea "Lake" salinity was around 6 psu. Since the value of Manheim and Chan (1974) was inferred from chloride profiles restricted to the top 8 m of sediment, we show in Fig.7A that, at our coring site, the top 8 m of sediment may have only preserved recent variations in chlorinity which cannot help to constrain glacial variations, suggesting that the lack of chloride content data at greater depths in the sediment may have led Manheim and Chan (1974) to

overestimate the bottom salinity of the "Black Sea" Lake by approximately 5 psu.

Several studies based on dynocyst fossil assemblages have estimated the surface salinity of the Black Sea "Lake" to a range from 7 to 12 psu (e.g. Marret et al., 2009; Mudie et al., 2001, 2002b). However, at the present time, robust constraints on ecological affinities do not appear to exist for dinocyst assemblages in the Black Sea "Lake" (Marret et al., 2004). Spiniferites cruciformis, a dinoflagellate cyst, was described for the first time in glacial sediments of the Black Sea, and had been initially considered as apparently adapted to low salinity environments (Wall et al., 1973). Later, this dinoflagellate was found in Late Glacial to Holocene sediments from the Marmara Sea (Mudie et al., 2001), which was a brackish lake (Zitter et al., 2008) until approximately 14.7 ka cal BP (Vidal et al., 2010). Spiniferites cruciformis has been found in sediments from the brackish Aral Sea (Sorrel et al., 2006) as well, and even from freshwater Lake Kastoria (Kouli et al., 2001). Most recently, S. cruciformis has been found in modern sediment from the brackish Caspian Sea (Marret et al., 2004), suggesting that it is tolerant in a wide range of salinities. Moreover, this taxon shows extreme morphological variability (Mudie et al., 2001; Wall et al., 1973). Such variability may be linked to fluctuations in salinity (Dale, 1996). However, no clear relationship between the different morphotypes and surface salinity has been established (Kouli et al., 2001; Mudie et al., 2001).

If these estimates based on dinocyst assemblages are correct, discrepancies with our results may be explained by an increase in salinity due to the evaporative condition that has occurred in the Black Sea "Lake" since approximately 14.5 ka cal BP (eg. Bahr et al., 2006, 2008). Therefore, we tested the validity of surface salinity estimates inferred from dinocyst assemblages (7 to 12 psu) with our modelling procedure by increasing the bottom water salinity from 1 to 7–12 psu after 14.5 ka cal BP. Utilized values were actually the minimum ones for bottom waters since water density is mainly driven by salinity, and since bottom waters have always been at least as saline as surface waters (further explanations are available in Fig. 7B). Using these alternative scenarios, modelled salinity profiles move away from measured one (Fig. 7B).

These sensitivity tests reinforced our result that the Black Sea "Lake" was a freshwater lake during the LGM, until the last reconnection dated to ~ 9 ka cal BP.

4.4. Hydrologic conditions since the last reconnection

4.4.1. Scenarios of reconnection

Both "Outflow" and "Flood" scenarios lead to simulated present day profiles which similarly fit measurements for the same range for vertical advection (ν_0) of 35 ± 10 cm/Kyr (Fig. 6A, B; Fig. 4A, B), indicating that these measurements do not allow us to distinguish between both hypotheses for reconnections in the Black Sea. The reason is that during the $\sim\!9$ ka following reconnection, the hydrologic impacts of the reconnection were lost by diffusion.

4.4.2. Hydrologic equilibrium of the Black Sea restricted to the last 2 Kyr The salinity scenarios leading to the "present day" simulated profiles that best fit the measurements predicted that the Black Sea reached its modern salinity level at 2 ± 0.5 ka cal BP, several millennia after reconnecting with the global ocean (Fig. 4), suggesting that the Black Sea was in hydrologic equilibrium for only the last 1500 to 2500 years. A well known sedimentary marker is the final invasion of Emiliania huxleyi, which is generally interpreted as the onset of modern Black Sea hydrologic conditions (Giunta et al., 2007). The age of this time marker is ca 2000 yr cal BP (Lamy et al., 2006), in very good agreement with our estimations. Therefore, salinization of the basin took place very slowly during ca 7000 yr, likely due to the large volume of the Black Sea and river inflows that may have been larger

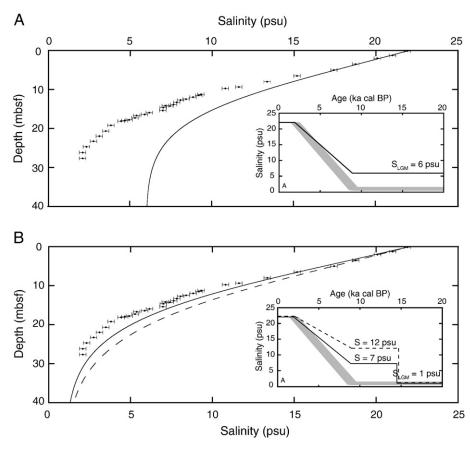


Fig. 7. Modelled present day salinity profiles (black lines) simulated for the alternative scenarios of salinity changes shown in inlay graphs, compared to the measured salinity data (black dots). Salinity scenarios were built as described in Fig. 4A (shaded area) and were modified in order to test the following alternative hypotheses. A: S_{LGM} was set to 6 psu instead of 1 psu in order to test the result of Manheim and Chan (1974). B: by assuming that the Black Sea "Lake" water column started to become stratified after the Bölling-Allerod (14.5 ka cal BP; Bahr et al., 2006, 2008), the salinity was set to increase from a S_{LGM} of 1 psu to 7 or 12 psu (the black line and the black dashed line, respectively, in the inlay graph) as predicted by dinocyst assemblages (Mudie et al., 2001). In all simulations, v_0 was set to 35 cm/Kyr.

than today. In fact, the salty Marmara Sea water intrusion occurred during a period of increased precipitation in the region (9–3 ka cal BP) (Borisova et al., 2006; Feurdean et al., 2008; Jones et al., 2007; Mudie et al., 2002a; Sperling et al., 2003). Using steady hydraulic considerations, Lane-Serff et al. (1997) concluded that from river inputs feeding the Black Sea twice as much as today (20,000 $\rm m^3/s)$, complete salinization would have been achieved within approximately 5 Kyr, in good agreement with our results.

5. Conclusion

Our results strongly suggest that, during the Last Glacial Period, the Black Sea "Lake" was a fresh and ^{18}O -depleted water body. Freshwater would have allowed Neolithic farming on ancient exposed Black Sea shelves. Our data did not allow us to finely characterize the rate of refilling for the Black Sea "Lake" during its last reconnection with the Mediterranean Sea. After the last reconnection, the salinity of the Black Sea reached its current value at $\sim\!2000\,\mathrm{yr}$ cal BP, in good agreement with the onset of modern Black Sea hydrologic conditions (Unit I deposition). Higher precipitation in the Black Sea drainage area during the Early Holocene could explain such a long time of salinization.

Acknowledgements

Our paper is a contribution to the ASSEMBLAGE project funded by the European Commission (EVK3-CT-2002-00090). We thank the crew of the research vessel *Marion Dufresne* for assistance during the ASSEMBLAGE 1 cruise. We also thank G. Leduc, Y. Ternois, and F. Ebersbach for on board pore water sampling. We are also grateful to N.

Çagatay for lending the sediment squeezer. We thank P. Henry for useful discussions and the three anonymous reviewers for their constructive comments. M.E. Böttcher wishes to thank A. Schipper and the Max Plank Society for technical and financial support, respectively. We are grateful to CNRS, IFREMER and Collège de France for providing salarial support to G. Soulet. Paleoclimate work at CEREGE is supported by grants from the Gary Comer Foundation for Science and Education, the European Community (Project Past4Future), the CNRS-INSU (BLACKMED project) and the Collège de France.

Appendices A, B. Supplementary data

Supplementary data associated with this article can be found, in the online version, at doi:10.1016/j.epsl.2010.04.045.

References

Adkins, J.F., Schrag, D.P., 2003. Reconstructing Last Glacial Maximum bottom water salinities from deep-sea sediment pore fluid profiles. Earth Planet. Sci. Lett. 216, 109–123.

Aksu, A., Hiscott, R.N., Mudie, P., Rochon, A., Kaminski, M.A., Abrajano, T., Yasar, D., 2002a. Persistent Holocene outflow from the Black Sea to the Eastern Mediterranean contradicts Noah's Flood hypothesis. GSA Today 12, 4–10.

Aksu, A.E., Hiscott, R.N., Yasar, D., Isler, F.I., Marsh, S., 2002b. Seismic stratigraphy of Late Quaternary deposits from the southwestern Black Sea shelf: evidence for non-catastrophic variations in sea-level during the last 10 000 yr. Mar. Geol. 190, 61–94. Arz, H., Lamy, F., Kwiecien, O., Dulski, P., Röhl, U., 2008. Holocene and Eemian sapropel

sedimentation in the anoxic basin of the Black Sea. Geophys. Res. Abstr. 10, 07288. Bahr, A., Arz, H.W., Lamy, F., Wefer, C., 2006. Late Glacial to Holocene paleoenvironmental evolution of the Black Sea, reconstructed with stable oxygen isotope records obtained on ostracod shells. Earth Planet. Sci. Lett. 241, 863–875.

Bahr, A., Lamy, F., Arz, H.W., Major, C., Kwiecien, O., Wefer, G., 2008. Abrupt changes of temperature and water chemistry in the Late Pleistocene and Early Holocene Black Sea. Geochem. Geophys. Geosyst. 9, Q01004. doi:10.1029/2007GC001683.

- Ballard, R.D., Coleman, D.F., Rosenberg, G.D., 2000. Further evidence of abrupt Holocene drowning of the Black Sea shelf. Mar. Geol. 170, 253–261.
 Berner, R.A., 1980. Early Diagenesis — A Theorical Approach. Princeton University Press.
- Berner, R.A., 1980. Early Diagenesis A Theorical Approach. Princeton University Press. Boles, J.R., Franks, S.G., 1979. Clay diagenesis in Wilcox sandstones of southwest Texas: implication of smectite diagenesis on sandstone cementation. J. Sed. Petrol. 49, 55–70.
- Borisova, O., Sidorchuk, A., Panin, A., 2006. Palaeohydrology of the Seim River basin, Mid-Russian Upland, based on palaeochannel morphology and palynological data. CATENA 66, 53–73.
- Boudreau, B.P., 1997. Diagenetic Models and Their Implementation. Springer, Berlin. Boudreau, B.P., Meysman, F.J.R., 2006. Predicted tortuosity of muds. Geology 34, 693–696. Bruyevich, S.V., 1952. Increasingly fresh waters under recent sediments of the Black Sea. Dokl. Akad. Nauk SSSR 84. 575–577.
- Dokl. Akad. Nauk SSSR 84, 575–577.

 Cox, R.A., Culkin, F., Riley, J.P., 1967. The electrical conductivity/chlorinity relationship in natural sea water. Deep Sea Res. Oceanogr Abstr. 14, 203–220.
- Dale, B., 1996. Dinoflagellate cyst ecology: modelling and geological applications. In: Jansonius, J., McGregor, D.C. (Eds.), Palynology: Principles and Applications. American Association of Stratigraphic Palynologists Foundation, Dallas TX, pp. 1249–1275.
- Egeberg, P.K., Dickens, G.R., 1999. Thermodynamic and pore water halogen constraints on gas hydrate distribution at ODP Site 997 (Blake Ridge). Chem. Geol. 153, 53–79. Feurdean, A., Klotz, S., Mosbrugger, V., Wohlfarth, B., 2008. Pollen-based quantitative
- Feurdean, A., Klotz, S., Mosbrugger, V., Wohlfarth, B., 2008. Pollen-based quantitative reconstructions of Holocene climate variability in NW Romania. Palaeogeogr. Palaeoclimatol. Palaeoecol. 260, 494–504.
- Giunta, S., Morigi, C., Negri, A., Guichard, F., Lericolais, G., 2007. Holocene biostratigraphy and paleoenvironmental changes in the Black Sea based on calcareous nannoplankton. Mar. Micropaleontol. 63, 91–110.

 Görür, N., Çagatay, M.N., Emre, Ö., Alpar, B., Saklnç, M., Islamoglu, Y., Algan, O., Erkal, T.,
- Görür, N., Çagatay, M.N., Emre, Ö., Alpar, B., Saklnç, M., Islamoglu, Y., Algan, O., Erkal, T., Keçer, M., Akkök, R., Karllk, G., 2001. Is the abrupt drowning of the Black Sea shelf at 7150 yr a myth? Mar. Geol. 176, 65–73.
- Hiscott, R.N., Aksu, A.E., Mudie, P.J., Marret, F., Abrajano, T., Kaminski, M.A., Evans, J., Çakiroglu, A.I., Yasar, D., 2007. A gradual drowning of the southwestern Black Sea shelf: evidence for a progressive rather than abrupt Holocene reconnection with the eastern Mediterranean Sea through the Marmara Sea Gateway. Quatern. Int. 167–168, 19–34.
- Jenden, P., Gieskes, J.M., 1983. Chemical and isotopic composition of interstitial water from Deep Sea Drilling Project Sites 533 and 534. In: Sheridan, R.E., Gradstein, F.M., et al. (Eds.), Initial Reports Deep Sea Drilling Project. US Government Printing Office, Washington, pp. 453–461.
- Jones, M.D., Roberts, C.N., Leng, M.J., 2007. Quantifying climatic change through the Last Glacial-Interglacial transition based on lake isotope palaeohydrology from central Turkey. Quatern. Res. 67, 463–473.
- Jørgensen, B.B., Weber, A., Zopfi, J., 2001. Sulfate reduction and anaerobic methane oxidation in Black Sea sediments. Deep Sea Res. Part I: Oceanogr. Res. Pap. 48, 2097–2120.
- Jørgensen, B.B., Böttcher, M.E., Lüschen, H., Neretin, L.N., Volkov, I.I., 2004. Anaerobic methane oxidation and a deep H₂S sink generate isotopically heavy sulfides in Black Sea sediments. Geochim. Cosmochim. Acta 68, 2095–2118.
- Kaplin, P.A., Selivanov, A.O., 2004. Late Glacial and Holocene sea level changes in semienclosed seas of North Eurasia: examples from the contrasting Black and White Seas. Palaeogeogr. Palaeoclimatol. Palaeoecol. 209, 19–36.
- Kouli, K., Brinkhuis, H., Dale, B., 2001. Spiniferites cruciformis: a fresh water dinoflagellate cyst? Rev. Palaeobot. Palynol. 113, 273–286.
- Kwiecien, O., Arz, H., Lamy, F., Wulf, S., Bahr, A., Röhl, U., Haug, G.H., 2008. Estimated reservoir ages of the Black Sea since the Last Glacial. Radiocarbon 50, 99–118.
- Kwiecien, O., Arz, H.W., Lamy, F., Plessen, B., Bahr, A., Haug, G.H., 2009. North Atlantic control on precipitation pattern in the eastern Mediterranean/Black Sea region during the Last Glacial. Quatern. Res. 71, 375–384.
- Lambeck, K., Sivan, D., Purcell, A., 2007. Timing of the last Mediterranean Sea Black Sea connection from isostatic models and regional sea-level data. In: Yanko-Hombach, V.V., Gilbert, A.S., Panin, N. (Eds.), The Black Sea Flood Question: Change in Coastline. Climate and Human Settlement. Springer, Heidelberg, pp. 797–808.
- Lamy, F., Arz, H.W., Bond, G.C., Bahr, A., Pätzold, J., 2006. Multicentennial-scale hydrological changes in the Black Sea and northern Red Sea during the Holocene and the Arctic/North Atlantic oscillation. Paleoceanography 21, PA1008. doi:10.1029/2005PA001184.
- Lane-Serff, G.F., Rohling, E.J., Bryden, H.L., Charnock, H., 1997. Postglacial connection of the Black Sea to the Mediterranean and its relation to the timing of Sapropel Formation. Paleoceanography 12, 169–174.
- Lericolais, G., Popescu, I., Guichard, F., Popescu, S.M., 2007. A Black Sea lowstand at 8500 yr B.P. indicated by a relict coastal dune system at a depth of 90 m below sea level. Geol. Soc. Am. Spec. Pap. 426, 171–188.
- Lericolais, G., Bulois, C., Gillet, H., Guichard, F., 2009. High frequency sea level fluctuations recorded in the Black Sea since the LGM. Global Planet. Change 66, 65–75.
- Luff, R., Wallmann, K., 2003. Fluid flow, methane fluxes, carbonate precipitation and biogeochemical turnover in gas hydrate-bearing sediments at Hydrate Ridge, Cascadia Margin: numerical modeling and mass balances. Geochim. Cosmochim. Acta 67, 3403–3421.
- Major, C., Ryan, W., Lericolais, G., Hajdas, I., 2002. Constraints on Black Sea outflow to the Sea of Marmara during the Last Glacial-Interglacial transition. Mar. Geol. 190, 19–34.
- Major, C.O., Goldstein, S.L., Ryan, W.B.F., Lericolais, G., Piotrowski, A.M., Hajdas, I., 2006. The co-evolution of Black Sea level and composition through the last deglaciation and its paleoclimatic significance. Quatern. Sci. Rev. 25, 2031–2047.
- Manheim, F.T., Chan, K.M., 1974. Interstitial waters of Black Sea sediments: new data and review. In: Degens, E.T., Ross, D.A. (Eds.), The Black Sea: Geology, Chemistry, and Biology. American Association of Petroleum Geologists, Tulsa, pp. 155–180.

- Manheim, F.T., Schug, D.M., 1978. Interstitial waters of Black Sea cores. In: Ross, D.A., Neprochnov, Y.P., et al. (Eds.), Initial Reports of the Deep Sea Drilling Project. U.S. Government Printing Office, Washington, pp. 637–651.
- Marret, F., Leroy, S., Chalié, F., Gasse, F., 2004. New organic-walled dinoflagellate cysts from recent sediments of Central Asian seas. Rev. Palaeobot. Palynol. 129, 1–20.
- Marret, F., Mudie, P., Aksu, A., Hiscott, R.N., 2009. A Holocene dinocyst record of a twostep transformation of the Neoeuxinian brackish water lake into the Black Sea. Ouatern. Int. 197, 72–86.
- Mudie, P.J., Aksu, A.E., Yasar, D., 2001. Late Quaternary dinoflagellate cysts from the Black, Marmara and Aegean seas: variations in assemblages, morphology and paleosalinity. Mar. Micropaleontol. 43, 155–178.
- Mudie, P.J., Rochon, A., Aksu, A.E., 2002a. Pollen stratigraphy of Late Quaternary cores from Marmara Sea: land-sea correlation and paleoclimatic history. Mar. Geol. 190, 233–260.
- Mudie, P.J., Rochon, A., Aksu, A.E., Gillespie, H., 2002b. Dinoflagellate cysts, freshwater algae and fungal spores as salinity indicators in Late Quaternary cores from Marmara and Black seas. Mar. Geol. 190, 203–231.
- Myers, P.G., Wielki, C., Goldstein, S.B., Rohling, E.J., 2003. Hydraulic calculations of postglacial connections between the Mediterranean and the Black Sea. Mar. Geol. 201, 253–267.
- Naudts, L., Greinert, J., Artemov, Y., Staelens, P., Poort, J., Van Rensbergen, P., De Batist, M., 2006. Geological and morphological setting of 2778 methane seeps in the Dnepr paleo-delta, northwestern Black Sea. Mar. Geol. 227, 177–199.
- Özsoy, E., Ünlüata, Ü., 1997. Oceanography of the Black Sea: a review of some recent results. Earth-Sci. Rev. 42, 231–272.
- Özsoy, E., Rank, D., Salihoglu, I., 2002. Pycnocline and deep mixing in the Black Sea: stable isotope and transient tracer measurements. Estuar. Coast. Shelf Sci. 54, 621–629.
- Paul, H.A., Bernasconi, S.M., Schmid, D.W., McKenzie, J.A., 2001. Oxygen isotopic composition of the Mediterranean Sea since the Last Glacial Maximum: constraints from pore water analyses. Earth Planet. Sci. Lett. 192, 1–14.
- Popescu, I., Lericolais, G., Panin, N., Normand, A., Dinu, C., Le Drezen, E., 2004. The Danube submarine canyon (Black Sea): morphology and sedimentary processes. Mar. Geol. 206, 249–265.
- Rank, D., Özsoy, E., Salihoglu, I., 1999. Oxygen-18, deuterium and tritium in the Black Sea and the Sea of Marmara. J. Environ. Radioactiv. 43, 231–245.
- Reimer, P.J., Baillie, M.G.L., Bard, E., Bayliss, A., Beck, J.W., Blackwell, P.G., Bronk Ramsey, C., Buck, C.E., Burr, G.S., Edwards, R.L., Friedrich, M., Grootes, P.M., Guilderson, T.P., Hajdas, I., Heaton, T.J., Hogg, A.G., Hughen, K.A., Kaiser, K.F., Kromer, B., McCormac, G., Manning, S., Reimer, R.W., Richards, D.A., Southon, J.R., Talamo, S., Turney, C.S. M., van der Plicht, J., Weyhenmeyer, C.E., 2009. IntCal09 and Marine09 radiocarbon age calibration curves, 0–50,000 years cal BP. Radiocarbon 51, 1111–1150.
- Rösler, H.J., Lange, H.J., 1976. Geochemische Tabellen. Ferdinand Enke Verlag, Stuttgart. Ryan, W.B.F., Pitman, W.C., 1998. Noah's Flood: The New Scientific Discoveries about the Event that Changes History, Simon & Schuster, New-York
- the Event that Changes History. Simon & Schuster, New-York.
 Ryan, W.B.F., Pitman, W.C., Major, C.O., Shimkus, K., Moskalenko, V., Jones, G.A.,
 Dimitrov, P., Gorür, N., Sakinç, M., Yüce, H., 1997. An abrupt drowning of the Black
 Sea shelf. Mar. Geol. 138, 119–126.
- Ryan, W.B.F., Major, C.O., Lericolais, G., Goldstein, S.L., 2003. Catastrophic flooding of the Black Sea. Annu. Rev. Earth Planet. Sci. 31, 525–554.
- Schrader, H.-J., 1979. Quaternary Paleoclimatology of the Black Sea basin. Sed. Geol. 23, 165–180.
- Schrag, D.P., DePaolo, D.J., 1993. Determination of δ^{18} O of seawater in the deep ocean during the Last Glacial Maximum. Paleoceanography 8, 1–6.
- Schrag, D.P., Hampt, G., Murray, D.W., 1996. Pore fluid constraints on the temperature and oxygen isotopic composition of the Glacial Ocean. Science 272, 1930–1932.
- Sorrel, P., Popescu, S.M., Head, M.J., Suc, J.P., Klotz, S., Oberhänsli, H., 2006. Hydrographic development of the Aral Sea during the last 2000 years based on a quantitative analysis of dinoflagellate cysts. Palaeogeogr. Palaeoclimatol. Palaeoecol. 234, 304–327
- Soulet, G., Ménot, G., Garreta, V., Rostek, F., Lericolais, G., Bard, E., in prep. Reservoir age changes of the Black Sea "Lake" through the Last Deglaciation: Paleoceanographic implications.
- Sperling, M., Schmiedl, G., Hemleben, C., Emeis, K.C., Erlenkeuser, H., Grootes, P.M., 2003. Black Sea impact on the formation of eastern Mediterranean sapropel S1? Evidence from the Marmara Sea. Palaeogeogr. Palaeoclimatol. Palaeoecol. 190, 9–21.
- Stoffers, P., Degens, E.T., Trimonis, E.S., 1978. Stratigraphy and suggested ages of Black Sea sediments cored during Leg 42B. In: Ross, D.A., Neprochnov, Y.P., et al. (Eds.), Initial Reports of the Deep Sea Drilling Project. U.S. Government Printing Office, Washington, pp. 483–488.
- Vidal, L., Ménot, G., Joly, C., Bruneton, H., Rostek, F., Çagatay, M.N., Major, C., Bard, E., 2010. Hydrology in the Sea of Marmara during the last 23 ka: implications for timing of Black Sea connections and sapropel deposition. Paleoceanography 25, PA1205. doi:10.1029/2009pa001735.
- Wall, D., Dale, B., Harada, K., 1973. Descriptions of new fossil dinoflagellates from the Late Quaternary of the Black Sea. Micropaleontology 19, 18–30. Yanko-Hombach, V.V., 2007. Controversy over Noah's Flood in the Black Sea: geological
- Yanko-Hombach, V.V., 2007. Controversy over Noah's Flood in the Black Sea: geological and foraminiferal evidence from the shelf. In: Yanko-Hombach, V.V., Gilbert, A.S., Panin, N. (Eds.), The Black Sea Flood Question. Springer, Heidelberg, pp. 149–203.
- Zitter, T.A.C., Henry, P., Aloisi, G., Delaygue, G., Çagatay, M.N., Mercier de Lepinay, B., Al-Samir, M., Fornacciari, F., Tesmer, M., Pekdeger, A., Wallmann, K., Lericolais, G., 2008. Cold seeps along the main Marmara Fault in the Sea of Marmara (Turkey). Deep Sea Res. Part I: Oceanogr. Res. Pap. 55, 552–570.
- Zubakov, V.A., 1988. Climatostratigraphic scheme of the Black Sea Pleistocene and its correlation with the oxygen-isotope scale and glacial events. Quatern. Res. 29, 1–24.